COMPARATIVE SEISMIC RISK ANALYSIS. EATHQUAKES M7.8 (1904- BULGARIA) AND (2023-TURKEY)

Boyko Ranguelov¹, Memet Salih Bayraktutan², Fathimath Shadiya³, Edelvays Spassov⁴, Julia Krumova⁵, Garo Mardirossian⁶

¹Maining and geology University – Sofia
²Technical University – Igdir
³Maldives National University – Male
⁴Kinemetrics – LA
⁵National Institute of Geophysics, Geodesy and Geography – Bulgarian Academy of Sciences
⁶Space Research and Technology Institute – Bulgarian Academy of Sciences e-mail: branguelov@gmail.com

Keywords: Earthquakes, Turkey, Bulgaria, Seismic risk

Abstract: The remarkable strong earthquakes occurred on 6th February 2023, attracted the whole world. Many victims and damages created worldwide wave of sympathy and help for the affected people and countries – Turkey and Syria. A lot of investigations have been done in all aspects of these tremendous events – seismological, geological, geodetic, geodynamic, social, economic, etc. The same magnitude seismic event struck a neighbor country – Bulgaria in 1904. Both events except of their magnitudes (M7.8) are also similar in the behavior of the strongest accompanying event – a foreshock (M7.2) in Bulgaria 20 minutes before the main event and the Turkish aftershock (M7.6), 9 hours after the main shock in Turkey thus giving the reason to consider these seismic events as "doublets" (by definition "doublets" are very strong seismic events in close time and space domain). The main focus of this research is to compare all possible similarities and differences of such doublets, thus giving the public a topic for discussion why, where and how we can learn our lessons and consider all details for the people protection and infrastructure safety.

СРАВНИТЕЛЕН АНАЛИЗ НА СЕИЗМИЧНИЯ РИСК. ЗЕМЕТРЕСЕНИЯТА С М7.8 (1904 г.- БЪЛГАРИЯ) И (2023 г.-ТУРЦИЯ)

Бойко Рангелов¹, Мемет Салих Байрактутан², Фатима Шадия³, Еделвайс Спасов⁴, Юлия Крумова⁵, Гаро Мардиросян⁶

¹Минно геоложки Университет – София ²Технически университет – Игдир ³Малдивски Национален Университет – Мале ⁴Кинеметрикс – Лос Анджелис ⁵Национален институт по геофизика, геодезия и география – Българска академия на науките ⁶Институт за космически изследвания и технологии – Българска академия на науките е-mail: branguelov@gmail.com

Ключови думи: Земетресения, Турция, България, сеизмичен риск

Резюме: Забележителните силни земетресения, настъпили на 6 февруари 2023 г., привлякоха вниманието на целия свят. Многото жертви и щети създадоха световна вълна от съпричастност и помощ към засегнатите хора и страни – Турция и Сирия. Извършени са много изследвания във всички аспекти на тези грандиозни събития – сеизмологични, геоложки, геодезически, геодинамични, социални, икономически и др. Сеизмично събитие със същия магнитуд става в България през 1904 г. И двете събития, имат сходни магнитуди (М7.8), но се отличават в поведението на най-силното съпътстващо събитие – форшок (М7.2) в България (20 минути преди основното събитие) и вторичен трус (афтершок) в Турция (М7.6), 9 часа след основния трус в Турция, което дава основание тези сеизмични събития да се разглеждат като "дублети" (по дефиниция "дублетите" са много силни сеизмични събития в близка времева и пространствена област). Основният фокус на това изследване е да се сравнят всички възможни прилики и разлики на такива дублети, като по този начин се даде на обществеността тема за дискусия защо, къде и как можем да научим нашите уроци и да разгледаме всички подробности за защитата и безопасността на хората и инфраструктурата.

Introduction

The terrible and devastating earthquakes (M7.8 and M7.5) on 6th February 2023 demonstrate the power of the nature and weakness and fragility of the human society to fight against powerful natural hazards. Affecting more than 20 million people in Turkey, the death poll reaches about 60 000 deaths and about three times more injured, 120 000 buildings destroyed and more than 60 billion economic losses in Turkey and Syria, this tremendous seismic event at the same time gave the possibility to study and extract the lessons learned and to prevent such heavy consequences when next similar event occurred. Following the context of the specific behavior of the seismic process this event can be attributed to the terminology using the word "doubles" of such a combination of two very strong earthquakes occurred in close space and time window - near Gaziantep and Kahramanmaras. The two strong earthquakes of 6th February demonstrated all peculiarities of the seismic process and its geophysical, seismological and social consequences. The similar effects have been observed also in 1904 in Bulgaria. On 4th of April, 1904 two very strong earthquakes (M7.2 and M7.8) occurred in a very close time and space domain. These seismic events can also be classified as a "doublet". So the comparative analysis of such very strong earthquakes can help to understand better the seismic process and the following risks for the population, infrastructure and the affected countries as a whole. This paper is targeted to the comparison of the case studies to the seismic doublets in Bulgaria and Turkey and their peculiarities with a focus on the seismic process, destructions, negative social consequences and the specifics if they exist and to extract knowledge which can be useful for the prevention of all possible negatives.

Geology conditions and tectonic setting

The investigated areas– Krasna-Kroupnik seismic source (Bulgaria-BG) and Gazientep-Kahramanmaraş (Turkey-TR) seismic zones are located in SW Bulgaria and SW Turkey respectively – as presented on Fig. 1. [1, 2]

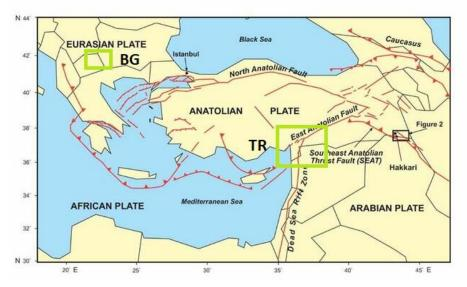


Fig. 1. Location of the investigated sites (green quadrangles) in Bulgaria (BG) and Turkey (TR)

Gazientep - Kahramanmaraş, Turkey earthquakes

The East Anatolian Fault (EAF) is positioned to the NE of Iskenderun bay of Aegean Sea and has more than 700 km long major strike-slip fault zone running from eastern to south-central Turkey. It forms the transform type tectonic boundary between the Anatolian Plate and the northward-moving Arabian Plate. The difference in the relative motions of the two plates is manifest in the left-lateral motion along the fault. The East and North Anatolian faults together accommodate the westward motion of the Anatolian Plate as it is squeezed out by the ongoing collision with the Eurasian Plate.

The East Anatolian Fault runs in a northeasterly direction, starting from the Maras Triple Junction at the northern end of the Dead Sea Transform, and ending at the Karliova Triple Junction where it meets the North Anatolian Fault (NAF).

Triassic and cretaceous old metamorphic rocks, covered by Eocene limestones and younger sediments and an ophiolite belt of the ancient obduction of the continental crust over the oceanic of Thetis are the main geologic units developed in the area. The fault zone produced several large M~7 earthquakes during the last centuries. The average rate is about a large earthquake in every

20–25 years. This means very high seismic activity and the EAF is recognized as a primary unit dominating the seismic hazard in Turkey, together with the North Anatolian fault. Both fault zones are under compression and the dominant mechanisms of earthquakes are the strike-slip type. The Anatolian microplate surrounded by the both main fault zones is squeezed and moved in general to the west – Fig. 2.

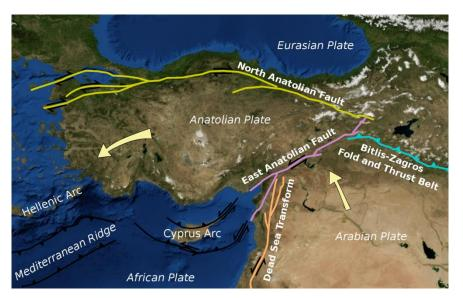


Fig. 2. Tectonic sketch (CSEM-EMSC) and main tectonic units dominating the geodynamic environment in Turkey

The active seismogenic faults are well studied in Turkey – Fig. 3 [3].

Aftershock activity is another parameter outlining the source zones of both events. Just for the statistics is important to mention that the aftershock process is not yet finished and will continue at least several years. This is a process of relaxation of the earth's crust substance generated the strong events.

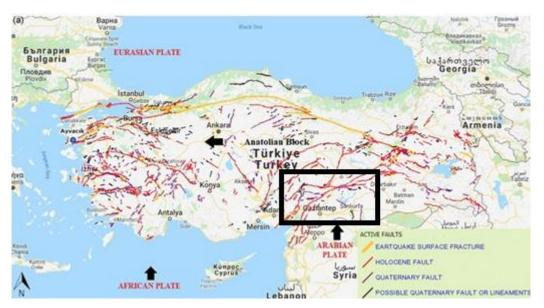


Fig. 3. Active faults map of Turkey and area of 6th Feb. 2023 earthquakes (black polygon)

Kresna-Kroupnik Bulgaria earthquakes

The geology of the Kresna-Kroupnik seismic zone (the most recently active area in Bulgaria) is dominated by Late Cretaceous intrusive rocks and Neogene sediments [3]. The tectonics is formed by the recent extension geodynamic regime due to the protrusion of the north branches of NAF. The area of the Kresna-Kroupnic earthquakes (M7.1 and M7.8) is located at the triple junction of the main three tectonic units – Rila-Rhodopean and Pirin, Ograzden and Struma – Fig. 4. They outlined typical block structures limited by grabens and faults sometimes seismically active [4]. As the main

geodynamic regime is extension the most mechanisms of the stronger events are normal type. Due to the complicated structure and the earth's crust fragmentation in the area frequently the low magnitude seismic events demonstrate variety of mechanisms and combinations of strike-slip, normal and trust type. The general neotectonic setting in the area is the block structure. This means that the Earth's crust is consistent with different sizes of blocks separated by vertical (large) and listric (mostly smaller) faults inclining to horizontal lineaments. The active faults have sparse distribution and demonstrate seismic activity, creep and sliding effects. – Fig. 5.



Fig. 4. Tectonic sketch (according [4]) and main tectonic units in Bulgaria. Red polygon indicated the area of 4th April, 1904 earthquakes

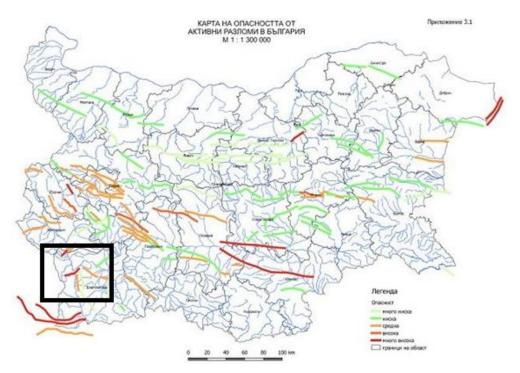


Fig. 5. Active faults map of Bulgaria and area of 4th April 1904 earthquakes (black polygon)

Data and comparison

Gazientep and Kahramanmaraş (Turkey) earthquakes

The strongest earthquakes (M7.8 and M7.5) shaken Turkey and Syria on 6th February 2023 are rather well studied and documented with all recent possibilities of the different sciences – seismology, geodynamics, geodesy, social sciences, remote sensing and space technologies, etc. Data about the earthquakes, mechanisms and geodynamics of the shocks, co-seismic displacements,

surface deformations, aftershock distributions, landslides and rock falls, tsunami and other primary and secondary effects are collected and published widely [5]. The intensive collapses and destructions of buildings, roads, dams, infrastructure, deaths, injured and homeless people, all these data are much more exact and correct in comparison with previous earthquakes, affected this area. The EAF produced many very strong seismic events in the past times. They were historically described and documented in the catalogues of the local and regional seismicity [5]. Recent technologies permit us to use remote sensing, satellite interferometry and other techniques which were not available in the previous times. This approach enrich our possibilities to study and investigate the processes and consequences of events with rather more efficiency.

Only for illustration two pictures are presented. Fig. 6a. shows the developments of the aftershock process after the first (M7.8) and prior the second (M7.5) earthquakes and Fig. 6b. presented approximately same time interval after the second seismic event. It is clearly visible that the aftershock sequence of the M7.8 event is strictly linked to the EAF, but the source of the M7.5 outlined by its aftershocks has mainly E-W direction [6].

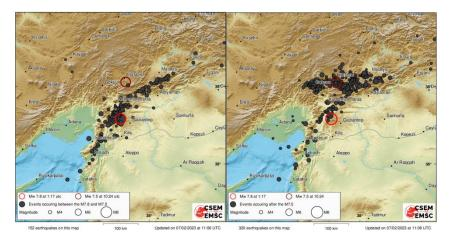
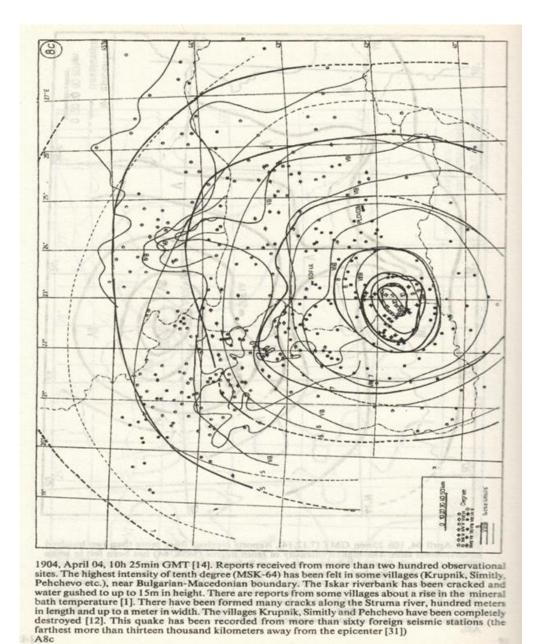


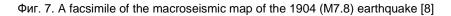
Fig. 6a (left) and 6b (right). Aftershocks after first (a) and second (b) shocks – 6th Feb.2023.

Kresna-Kroupnik (Bulgaria) earthquakes

The strongest earthquakes occurred on 4th April, 1904. M7.1 (considered foreshock) and M7.8 (main event) occurred in a time domain of about 20 minutes during the day time - around 10 o'clock AM. Most people were outdoor that's why the number of victims and injured were surprisingly low several tens. The destructed buildings are estimated about several hundreds. It is important to mention that the epicenter was in a low populated mountain region. The felt aftershocks reported between the two strong shocks are about 20 (the strongest ones -2 with magnitudes around 5.0) [7]. The immediate strongest aftershock of the sequence was reported about 8 hours later with magnitude 5.5 (intensity VII) and 1.5 year later the strongest aftershock of the whole sequence with magnitude 6.4. A set of more than 50 updated macroseismic maps related to these strong seismic events and their aftershocks have been prepared and published in 2001 [7]. A catalogue of historical earthquakes in the area (more than 100 events - years 890-1899) and more than 3 000 seismic events (1900-1975) has been created. All catalogue parameters of the investigated seismic events are extracted from the local reports and estimated magnitudes from the macroseismic information. A facsimile presents the macroseismic map of the M7.8 earthquake of 4th April, 1904 – Fig. 7. Twenty five macroseismic maps related to these strong events and their aftershocks have been created and published in 2001 [7]. For the transformation of the macroseismic map to Peak Ground Acceleration (PGA) specialized seismic hazard modelling was performed. The results might be useful for the comparative analysis. The obtained PGA values of the model are compatible with the macroseismic observations. The important issue is the partial location of the village Kroupnik on the trace of the observed fault dislocation due to the M7.8 earthquake - Fig. 8. The modelled values of the PGA reach 0.5-0.55 g.

To be able to study and compare both – Bulgaria and Turkey doublets several tables were created reflecting the main parameters (similarities and differences) of these earthquakes.





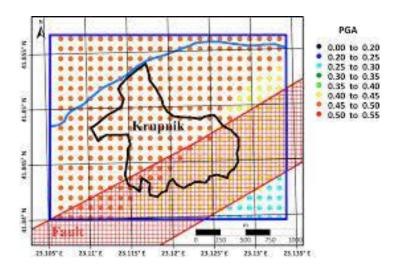


Fig. 8. Map of the PGA values modeling results [8]

Table 1. General parameters of the investigated main seismic events in Bulgaria (4th April, 1904) and Turkey (6th February, 2023)

Earthquake "doublet"	Time	Coordina tes	Magnit ude	Intensity (max)	Depth [km]	Time difference	Distance difference
Bulgaria (BG- Kresna-Kroupnik)	Day				In Earth's crust	~20 min	~20 km
First event- BG1- (foreshock)	10h 02 min	41.78N 22.98E	7.2	IX-X EMS	15		
Second event- BG2 (main)	10h 26 min	41.80N 23.10E	7.8	X EMS	18		
Turkey (TR- Gaziantep - Kahramanmaraş)	Night/ Day				In Earth's crust	~9 hours	~100 km
First event - TR1 (main)	01h 17 min	37.22N 37.02E	7.8	XI-XII EMS	10		
Second event- TR2- (aftershock)	10h 24min	38.02N 37.20E	7.5	X-XI EMS	15		

Table 2. Characteristic parameters and geodynamic environment

Events	BG1	TR1	BG2	TR2	
Secondary					
effects:					
Faults	Normal	Strike-slip	Normal	Strike-slip	
Geodynamic	Extension	Compression	Extension	Compression	
environment					
Coseismic	Vertical	Extremely large	Large	Large	
deformations displacement up to		deformations up to	displacement (~5-	deformations up to 10m	
1-2m		20m width and 10^2 –	10m), 40km (E-W)	width and $10^2 - 10^3$ m	
		10 ³ m length. 7m	length	length. (~5m) horizontal	
		horizontal displ.(-5 to		displacement. (-4 to +4	
		+4 m) – vertical.		m) – vertical.	
Cracks	Many cracks –	400 km surface	Many cracks,	60-80 km total	
	Up to 1m width.	ruptures	1perpendicular to	surface ruptured cracks	
			the river bed.		
			Length ~40 km.		
Foreshocks	3 felt (M~3)	1 felt (M~5)	n/a	n/a	
Aftershocks	10 ² -10 ³ (7 years)	10 ³ -10 ⁴ (expected)	10 ² -10 ³ (7 years)	10 ³ -10 ⁴ (expected)	
Tsunamis	River flow	(1-2m Alexandreta)	River flow	n/a	
Intensity areas	60 000 km ² – felt	200 000 km ² -felt	80 000 km ² -felt	150 000 km ² – felt	
	100 km ² –IX-EMC	3 000 km ² - XEMC	300 km ² - X EMC	2 000 km ² - X EMC	
Max felt	More than 200 km	More than 2000km	More than 300 km	More than 1000km	
distance					
Max	No records	Very rich collection of	No records	Very rich collection of	
acceleration:		records ~150		records ~160	
measured	No data	0.5-1.2(2.2)g	No data	0.6g	
calculated	0.45-0.5g (model)	1-1.2g modelled	0.5g (model)	0.7-0.8g	
"Unus	Rumbling, 5 m	Strong sounds.	Mineral water	Strong sounds.	
ual"	water rise	Lack of destructions	temperature rise,	Lack of destructions in	
observations		in Erzin (30-50 km	Dam formed like	Erzin (50-80 km from	
		from the fault –	lake on Struma	the fault – Intensity IX-	
		Intensity IX)	river bed (tsunami	VIII).	
		Earthquake prediction	?).	Earthquake prediction	
		by Frank		by Frank Hoogerbeets -	
		Hoogerbeets -NL		NL	

Total losses and Social effects

Deaths – 60 000 (~50 000TUR) (10 000 SYR), Injured ~120 000, homeless, buildings collapsed – TR 67 209, buildings damaged-111 120, cities and villages affected, losses –primery-secondary about 100 bil (TUR) and about - 11 bil in Syria, infrastructure `fires and dam collapse (Syria), roads disruption, etc.[9]. Data extracted from [12].

The extensive study has been performed by different authors of the GPS, satellite and on-land measurements of the co-seismic deformations. Similar results have been obtained by the Bulgarian team [10].

Conclusions

A comparative study of the very strong earthquakes in Kresna-Kroupnik (Bulgaria, 1904 [11]) and Gazientep – Kahramanmaraş (Turkey, 2023) has been done considering the geophysical, seismological and social parameters and sequences in the context of the geological and tectonic environment of the shocks.

The comparison shows that these similar in power events have very significant differences in many aspects. Even their seismological parameters are close; the produced effects are completely incompatible [12].

The main conclusion about these differences are revealed and the dependencies discovered – larger area of destruction for the Turkish case, huge number of fatalities, incredible economic losses are due to the very much specifics outlined in the paper – low quality of buildings, extended infrastructure, high density of population, etc. are the main factors for such huge negative effects.

On the other side – Bulgaria case – low density of population, day time of occurrence, much smaller area of high intensities, stable wood flexible constructions of the buildings and lack of industries leads to extremely low number of victims, destructions and economic losses.

Acknowledgements

This work has been carried out in the framework of the National Science Program "Environmental Protection and Reduction of Risks of Adverse Events and Natural Disasters", approved by the Resolution of the Council of Ministers № 577/17.08.2018 and supported by the Ministry of Education and Science (MES) of Bulgaria (Agreement № Д01-271/09.12.2022) and supported by the scientific program of the Bulgarian Academy of Science and Arts (BANI http://basa.bg/en/) and its Centre of Natural and Engineering Science (https://basa.bg/index.php/otdeleniq-na-bani/nauka/314) and National scientific program "Security and Defence", task 1.1.6 "Analysis of the risk and threats, design and development of conceptual generating models and software for efficiency increase of the control of forces and means for influence on natural disasters, accidents and crises of the critical infrastructure in the territory of Republic of Bulgaria", according to Agreement № Д01-74/19.05.2022 between Ministry of Education and Science and The Bulgarian Defence Institute "Prof. Tsvetan Lazarov" for fulfilment of National Scientific Program "Security and Defence" accepted with decree of the Council of Ministers № 731 from 21.10.2021.

References:

- 1. https://www.mindat.org/photo-1187573.html
- 2. https://www.researchgate.net/publication/265077593_SEISMIC_HAZARD_ASSESSMENT_FOR_PHASE-I_DESIGN_HAKKARI_DAM_TURKEY/figures?lo=1
- 3. https://www.hurriyetdailynews.com/fault-lines-crisscrossing-turkey-23606
- Sesetyan, K., M. Stucchi, V. Castelli and A.A. Gomez Capera, 2023, Kahramanmaraş Gaziantep Türkiye M7.7 Earthquake, 6 February 2023 (04:17 GMT+03:00). Large historical earthquakes of the earthquakeaffected region: a preliminary report., (Ed. Boğaziçi University, Kandilli Observatory and Earthquake Research Institute, Department of Earthquake Engineering 12 pp.
- 5. https://www.emsc-csem.org/Earthquake/
- Ranguelov, B., Rizhikova S. and Toteva T., 2001. The earthquake (M7.8) source zone (South-West Bulgaria), (Sofia: Bulgarian Academy of Sciences Pres) 279 pp.
- Ranguelov, B, Kisiov At, Dimovsky S, Spassov E, Krumova Y., SEISMIC HAZARD ASSESSMENT OF HIGH SEISMIC RISK LOCATED SETLEMENTS., Proc. SES 2022, 18th Int. Sci. Conf, SPACE, ECOLOGY,SAFETY, 19th – 21st October 2022, Sofia, Bulgaria
- Lekkas, E., Carydis, P., Vassilakis, E., Mavroulis, S., Argyropoulos, I., Sarantopoulou, A., Mavrouli, M.,Konsolaki, A., Gogou, M., Katsetsiadou, K.-N., Kotsi, E., Spyrou, N.-I., Diakakis, M., Kranis, H., Skourtsos, E., Lozios, S., Soukis, K. (2023). The 6 February 6 2023 Turkey-Syria Earthquakes. Newsletter of Environmental, Disaster and Crises Management Strategies, 29, ISSN 2653-9454, DOI: 10.13140/RG.2.2.17643.82726 https://www.preventionweb.net/news/preliminary-report-february-6-2023-earthquakes-turkiye
- Atanasova, M. Pl. Raykova, H. Nikolov., 2023, DETERMINING THE DEFORMATIONS OF THE EARTH'S SURFACE AFTER THE EARTHQUAKES IN TURKEY-SYRIA OF 06 FEBRUARY 2023 – INITIAL RESULTS. Compt. Rend. de l'Acad.Bulg.Sci. *Tome 76, No 4, 2023.*
- 10. Watzof, S. 1905. Tremblements de terre en Bulgarie, N0 5, Sofia, 280pp.
- 11. Grigorova, E. and B. Grigorov. 1964 Epicentres and seismic lineaments in Bulgaria. (In Bulgarian with a French summary)
- 12. https://www.worldvision.org/disaster-relief-news-stories/2023-turkey-and-syria-earthquake-faqs